

29 March 2022

Company Announcements Platform ASX Limited 20 Bridge Street SYDNEY NSW 2000

Dear Sir / Madam

Investor Presentation - Ord Minnett Conference

In accordance with Gold Road Resource Limited's Continuous Disclosure Policy, enclosed is a copy of the Investor Presentation which is being released to the ASX Market Announcements Platform ahead of the Company's presentation at the Ord Minnett Conference.

This release has been authorised by the Board of Directors.

Yours faithfully

Gold Road Resources Limited

Hayden Bartrop Company Secretary ASX Code GOR

ABN 13 109 289 527

COMPANY DIRECTORS

.....

Tim Netscher Chairman

Duncan Gibbs

Managing Director & CEO

Brian Levet

Non-Executive Director

Denise McComish
Non-Executive Director

Maree Arnason

Non-Executive Director

Hayden Bartrop

Company Secretary

CONTACT DETAILS

Principal & Registered Office Level 2, 26 Colin St West Perth WA 6005

www.goldroad.com.au perth@goldroad.com.au

T +61 8 9200 1600 F +61 8 6169 0784



For further information, please visit www.goldroad.com.au or contact:

Gold Road Resources

Duncan Hughes

Manager – Corporate Development & Investor Relations

Tel: +61 8 9200 1600

Media Enquiries

Peter Klinger

pklinger@canningspurple.com.au

Cannings Purple

Tel: +61 411 251 540

ORD MINNETT CONFERENCE 2022

DUNCAN HUGHES

MANAGER: INVESTOR RELATIONS & CORPORATE DEVELOPMENT



DISCLAIMER IMPORTANT NOTICES

Nature of this document: The purpose of this presentation is to provide general information about Gold Road Resources Limited (the 'Company'). Unless otherwise stated herein, the information in this presentation is based on the Company's own information and estimates. In attending this presentation or viewing this document you agree to be bound by the following terms and conditions. This document has been prepared by the Company. Information in this document should be read in conjunction with other announcements made by the Company to the Australian Securities Exchange and available at www.goldroad.com.au or <a href="https://www.

Not an offer: This presentation is for information purposes only and does not constitute or form any part of any offer or invitation to sell or issue, or any solicitation of any offer to purchase or subscribe for, any securities in the Company in any jurisdiction. This presentation and its contents must not be distributed, transmitted or viewed by any person in any jurisdiction where the distribution, transmission or viewing of this document would be unlawful under the securities or other laws of that or any other jurisdiction.

Not financial product advice: This presentation does not take into account the individual investment objectives, financial situation and particular needs of each of the Company's Shareholders. You may wish to seek independent financial and taxation advice before making any decision in respect of this presentation. Neither the Company nor any of its related bodies corporate is licensed to provide financial product advice in respect of the Company's securities or any other financial products.


Forward-looking statements: Certain statements in the presentation are or may be "forward-looking statements" and represent the Company's intentions, projections, expectations or beliefs concerning, among other things, future operating and exploration results or the Company's future performance. These forward looking statements speak, and the presentation generally speaks, only at the date hereof. The projections, estimates and beliefs contained in such forward looking statements necessarily involve known and unknown risks and uncertainties, and are necessarily based on assumptions, which may cause the Company's actual performance, results and achievements in future periods to differ materially from any express or implied estimates or projections. Accordingly, readers are cautioned not to place undue reliance on forward looking statements. Relevant factors which may affect the Company's actual performance, results and achievements include changes in commodity price, foreign exchange fluctuations and general economic conditions, increased costs and demand for production inputs, the speculative nature of exploration and project development, diminishing quantities or grades of reserves, political and social risks, changes to laws and regulations, environmental conditions, and recruitment and retention of personnel.

Disclaimer: No representation or warranty, express or implied, is made by the Company that the material contained in this presentation will be achieved or prove to be correct. Except for statutory liability which cannot be excluded, each of the Company, its directors, officers, employees, advisers and agents expressly disclaims any responsibility for the accuracy, fairness, sufficiency or completeness of the material contained in this presentation, or any opinions or beliefs contained in this document, and excludes all liability whatsoever (including in negligence) for any loss or damage which may be suffered by any person as a consequence of any information in this presentation or any error or omission there from. The Company is under no obligation to update or keep current the information contained in this presentation or to correct any inaccuracy or omission which may become apparent, or to furnish any person with any further information. Any opinions expressed in the presentation are subject to change without notice.

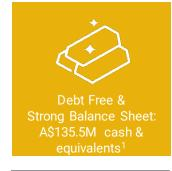
Unverified information: This presentation may contain information (including information derived from publicly available sources) that has not been independently verified by the Company.



SUSTAINABLE VALUE FOR **SHAREHOLDERS**

















^{*100%} basis. Otherwise Gold Road attributable. Gold Road operates to a calendar financial year

¹ As at 31 December 2021. Refer to ASX Announcement dated 31 January 2022

² Refer to ASX announcement dated 17 February 2022 and 31 January 2022. Resources and Reserves attributable to Gold Road

³ Refer to ASX announcement dated 31 January 2022. Gold Road attributable

⁴Refer to ASX announcements dated 16 September 2020, 28 March 2022 and 9 September 2021. Future dividends are subject to Gold Road Dividend Policy and subject to Board approval.

⁵ Refer to ASX announcement dated 28 March 2022

A LOW RISK MINING JURISDICTION

GRUYERE: A TIER 1 GOLD MINE

Gruyere: A World Class Discovery

Gold Road discovered Gruyere in 2013

- Gruyere JV signed in 2016
- First Gold in June 2019

Gruyere: Simple Low-cost Mining

- A large open pit with low strip ratio
- Consistent grade and >9,200 oz per vertical metre

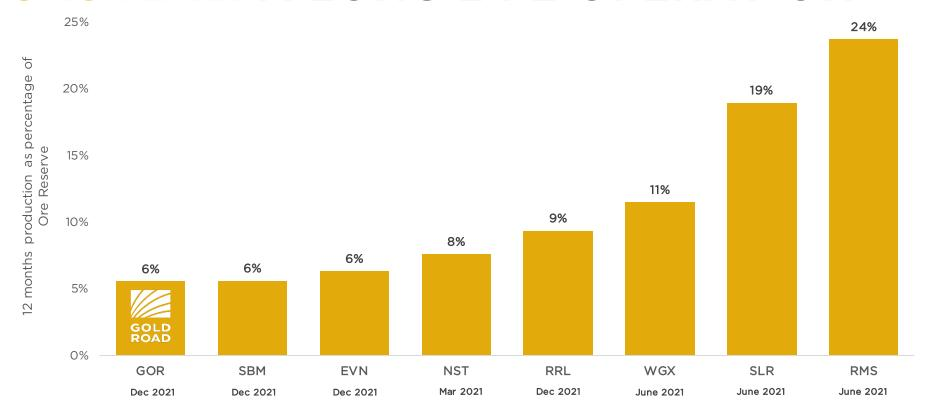
Gruyere: Simple Processing

- New SABC and gravity-CIL plant built for purpose
- Coarse grind, rapid leach time, >90% recovery



YAMARNA: AN UNDER EXPLORED GREENSTONE BELT

GRUYERE: A LONG LIFE OPERATION



ANNUAL PRODUCTION TO DEC 2021 AS A PERCENTAGE OF ORE RESERVES



SUSTAINABILITY: ADVANCING OUR FUTURE

GOLD ROAD: LEADING THE PACK & JOINING THE DJSI*

Operating Safely: LTIFR of 2.31

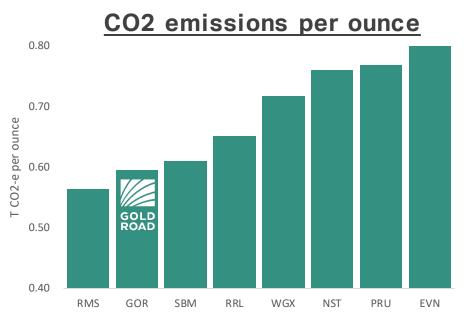


Chart source figures derived from respective company 2021 Sustainability or Annual Reports. 12 month period of production. GOR and NST report to a calendar year whilst others report to a 30th June end. Company scope 1 & 2 emissions.









Reporting aligns with with GRI Standards (Core), Sustainability Accounting Standards Board (SASB), and compliant with ASX Corporate Governance Council's Principles & Recommendations.

ISO 14001, ISO 45001 and International Cyanide Management Code certifications attained.

Gold Road welcomed to DJSI in Times Square





^{*}DJSI: Dow Jones Sustainability Index Australia. Only 9 ASX Resources companies are in index. Other gold companies are NCM and EVN ¹LTIFR (Lost Time Injury Frequency Rate) as at 31 December 2021 as a weighed average of GOR & Gruyere.

2021 REPORTING SUITE

ADVANCING OUR FUTURE



2021 Annual Report

The 2021 Annual Report is a summary of Gold Road's operations, activities and financial position as at 31 December 2021



2021 Sustainability Report

The 2021 Sustainability Report is a summary of Gold Road's sustainability approach, actions and performance as at 31 December 2021



2021 Modern Slavery Statement

The 2021 Modern Slavery
Statement details what Gold
Road has done to prevent and
identify any risks of modern
slavery in our operations and
supply chain as at
31 December 2021



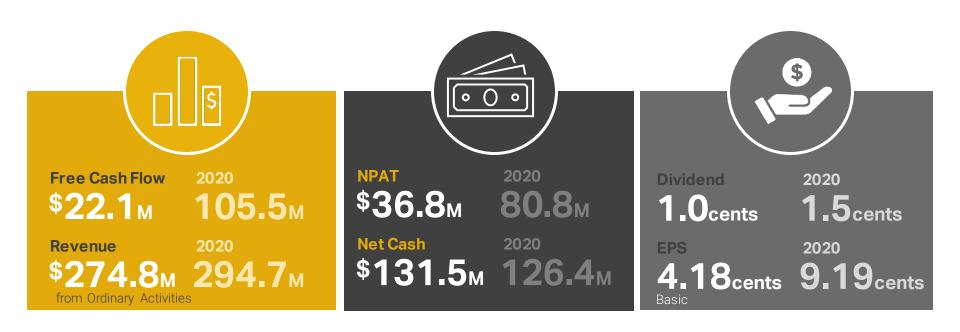
2021 Corporate Governance Statement

The 2021 Corporate Governance Statement describes Gold Road's corporate governance framework, policies and practices as at 31 December 2021



Note: See ASX announcements dated 28 March 2022 PAGE | 7

GOLD ROAD - 2021 ANNUAL RESULTS




Note: See ASX announcement dated 28 March 2022

Gruyere

PRODUCTION





GRUYERE - 2021 OPERATING SUMMARY

Operation (100% basis)	Unit	Dec 2021 Qtr	Sep 2021 Qtr	Jun 2021 Qtr	Mar 2021 Qtr	2021#
Ore Mined	kt	3,164	2,591	2,602	1,946	10,303
Waste Mined	kt	7,541	7,815	7,421	6,325	29,103
Strip Ratio	w:o	2.38	3.02	2.85	3.25	2.82
Mined Grade	g/t	1.00	0.88	0.87	1.07	0.95
Ore Milled	kt	2,236	2,101	1,986	2,116	8,439
Head Grade	g/t	1.04	0.94	0.92	1.12	1.01
Recovery	%	91.2	89.5	89.8	91.2	90.5
Gold Produced**	oz	67,813	59,371	53,132	66,213	246,529
Cost Summary (GOR)***						
Mining	A\$/oz	190	204	135	100	158
Processing	A\$/oz	639	712	702	561	649
G&A	A\$/oz	102	130	156	132	128
Ore Stock & GIC Movements	A\$/oz	(38)	(39)	(63)	(24)	(40)
By-product Credits	A\$/oz	(2)	(3)	(5)	(2)	(3)
Cash Cost	A\$/oz	891	1,005	924	767	892
Royalties, Refining, Other	A\$/oz	80	80	85	76	80
Rehabilitation*	A\$/oz	20	17	19	14	18
Sustaining Leases	A\$/oz	108	115	129	102	113
Sustaining Capital & Exploration	A\$/oz	427	480	502	427	455
All-in Sustaining Costs ²	A\$/oz	1,526	1,697	1,659	1,386	1,558

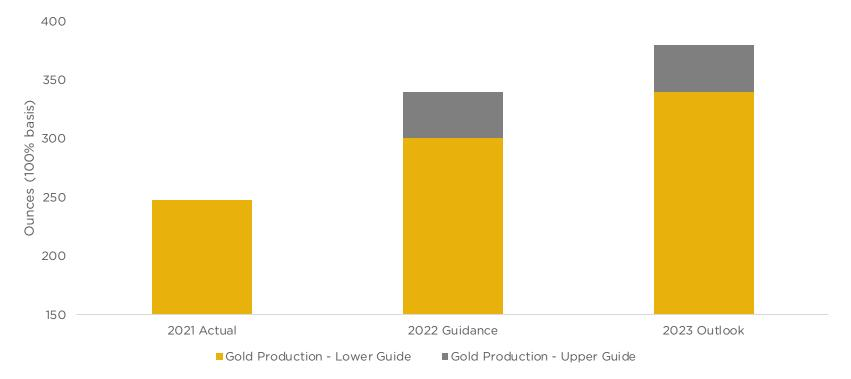
Gold Sold (GOR)	OZ	35,460	28,350	28,425	32,100	124,335
Average Sales Price	A\$/oz	2,309	2,231	2,145	2,138	2,210

^{100%} basis unless otherwise stated.*Rehabilitation includes accretion and amortisation. #Gold Road operates to a calendar financial year. ** Gold produced is after GIC adjustment ***Cost per ounce reported against gold ounces produced during the quarter and either sold or held as dore/bullion during the quarter. Goldfields Ltd is the Operator of the Gruyere JV.

²Attributable AISC. Refer to ASX announcement 31 January 2022

GRUYERE GOLD PRODUCTION

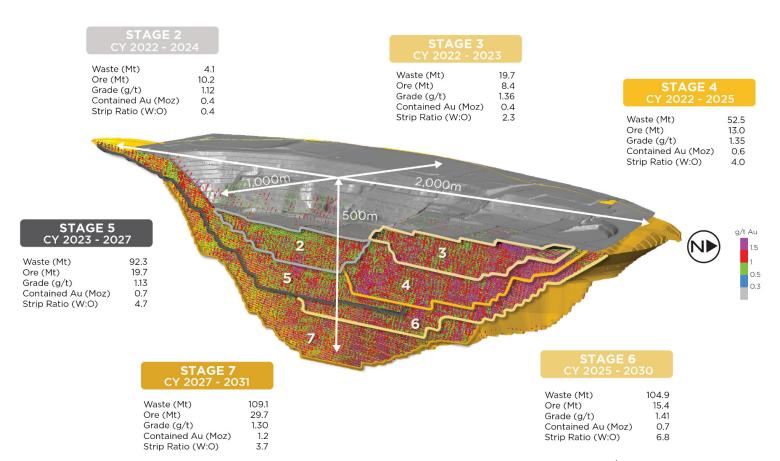
INCREASING TO A SUSTAINABLE 350,000 ozpa*



GRADE AND THROUGHPUT LIFTS PRODUCTION



GRUYERE: GRADE INCREASING





Growth







ORE RESERVE GROWTH 2021

28% GROWTH TO ORE RESERVE

GRUYERE JV ORE RESERVES GROW BY 0.98 MOZ¹:

Total Reserves: 4.45 Moz

Total Open Pit Resources: 7.38 Moz

ORE RESERVE GROWTH DRIVEN BY:

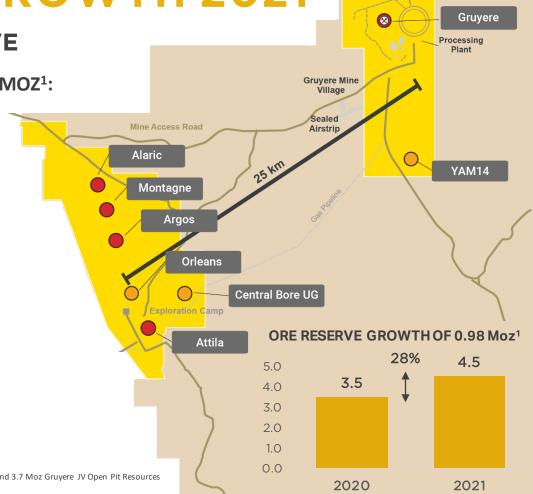
Addition of 1.2 Moz of Indicated Resources

Steepening pit slopes by up to 4 degrees

TOTAL GOLD ROAD ATTRIBUTABLE

Ore Reserve: 2.23 Moz

Mineral Resource: 4.71 Moz+



Waste Dumps &

Tailings Storage

¹100% Basis. Refer to ASX announcement dated 17 February 2022 & 31 January 2022

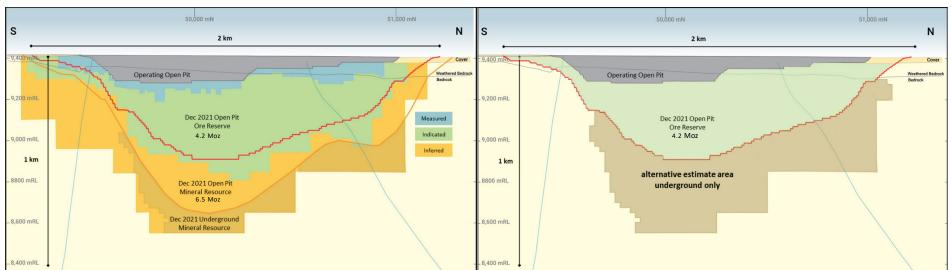
⁺ Includes 0.5Moz of 100% owned Resources at Yamarna, 0.5 Moz of Gruyere Underground Resource and 3.7 Moz Gruyere JV Open Pit Resources

GRUYERE RESERVES & RESOURCES

TWO ALTERNATIVE RESOURCE ESTIMATES BELOW ORE RESERVES

REPORTED RESOURCES

ALTERNATIVE ESTIMATE

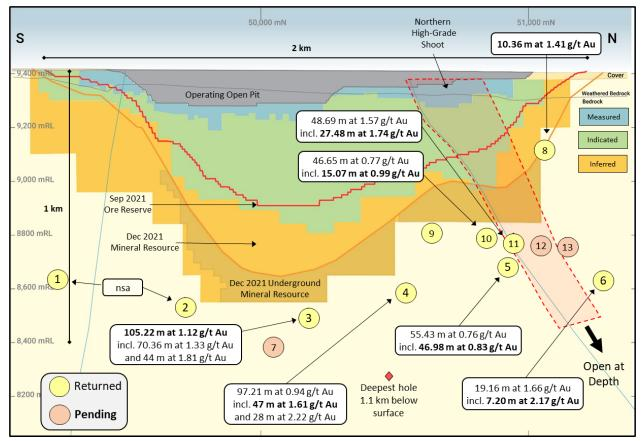


RESOURCES CONTINUE TO 850 METRES BELOW SURFACE



GRUYERE DEEP DRILLING

UNDERSTANDING THE SCALE OF THE MINERALISED SYSTEM





PAGE | 16

Growth

YAMARNA MEANINGFUL DISCOVERY

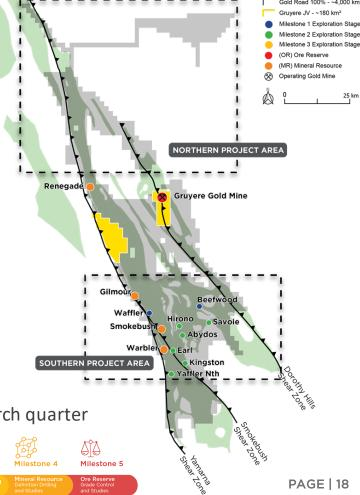




EXPLORATION

STRATEGY OF MEANINGFUL DISCOVERY

- Targeting discovery of a 100% owned operation
 - Exploring for >1 Moz resource on 100% owned ground
 - Strategy aligned to a discovery that 'moves the dial'
 - Focus in the Southern Project Area
 - Yamarna Resources grow to 0.51 Moz
- 2022 Exploration Budget of A\$30M (excluding Gruyere JV)
 - Increased focus on RC & diamond drilling targets
 - Encouraging results from Earl, Abydos & Waffler
 - RC/DDH rigs mobilising to site with aircore rigs due later in March quarter









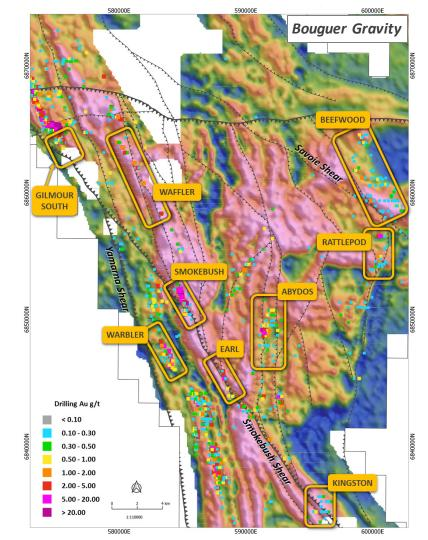




EXPLORATION

SOUTHERN PROJECT AREA

- Southern Project Area remains a key focus for exploration
- Key geological elements 'The Right Stuff'
 - Broadest and thickest greenstone package
 - Fundamental structural architecture
 - Favourable host rocks 'fertile' granites, porphyry intrusions, differentiated mafic intrusions
- Underexplored
- Multi-kilometre regolith anomalies defined through aircore
- Multi-economic intersections returned in bedrock
- Target testing & target generation in 2022

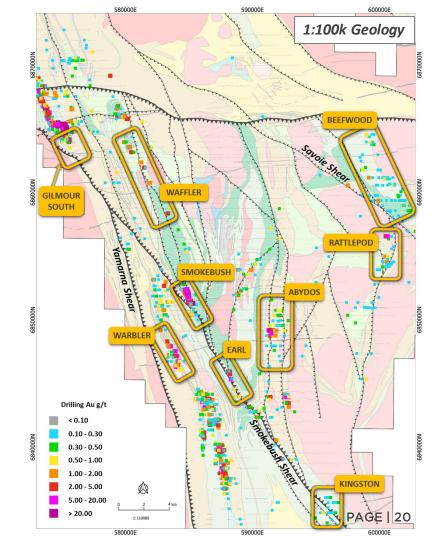


EXPLORATION

SOUTHERN PROJECT AREA

Several highly prospective targets including;

- Abydos (Milestone 2)
 - >3 km gold-in-regolith and bedrock, multiple laminated quartz veins, sericite-albite-pyrite altered porphyry
 - 22 metres at 1.38 g/t Au & 4 metres at 9.13 g/t Au
- Earl (Milestone 2)
 - shear hosted mineralisation, biotite-pyrite altered sediment-dolerite package
 - 17 metres at 1.27 g/t Au & 15 metres at 1.18 g/t Au
- Waffler (Milestone 1)
 - >4 kilometre gold-in-regolith trend, quartz vein hosted
 - 10 metres at 1.03 g/t Au



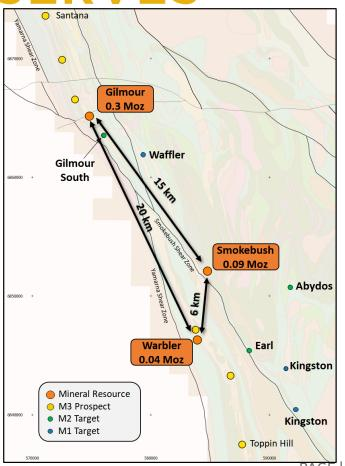
RESOURCES AND RESERVES

YAMARNA GROWTH

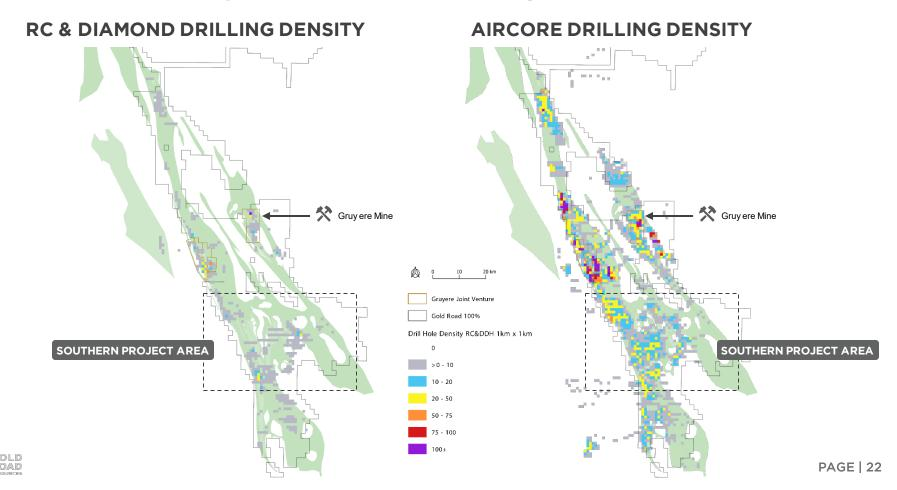
Gold Road 100% Owned Yamarna Resources

- 70% (0.21 Moz) increase in Mineral Resources¹
- 6.4 Mt at 2.44 g/t Au for 0.51 Moz
- Optionality on potential future standalone operation or toll treat

Gold Road (100% owned) - December 2021							
Mineral Resource	Tonnes (Mt)	Grade (g/t Au)	Contained Metal (Moz Au)				
Renegade Open Pit	1.86	1.13	0.07				
Gilmour Open Pit & Underground	2.87	3.28	0.30				
Smokebush Open Pit	1.09	2.61	0.09				
Warbler Open Pit	0.62	2.14	0.04				
Total	6.45	2.44	0.51				



YAMARNA UNDER EXPLORED



DELIVERING SHAREHOLDER VALUE





Strong business and balance sheet





Consistent production forecast for >10 years





Growing production to ~350 kozpa

Focus on discovery at Yamarna

Disciplined approach to inorganic growth

Shareholder Returns*



Dividend paid and DRP
TSR (from Gruyere discovery): ~1,415%

* Total shareholder returns from 11 October 2013 to 24 March 2022: 11c – 164c plus 2.5c in dividend payments



INVESTOR RELATIONS ENQUIRIES

Duncan Hughes: Manager – Corporate Development & Investor Relations Tel: +61 8 9200 1600 | duncan.hughes@goldroad.com.au

PAGE | 23

APPENDICES

- Competent Persons Statements
- Mineral Resource Statement
- Ore Reserve Statement

Hedge Book

Resource Long Sections



COMPETENT PERSONS STATEMENT

Exploration Results

The information in this report which relates to Exploration Results is based on information compiled by Mr Andrew Tyrrell, General Manager – Discovery for Gold Road. Mr Tyrrell is an employee of Gold Road, and a Member of the Australasian Institute of Geoscientists (MAIG 7785). Mr Tyrrell is a holder of Gold Road Performance Rights. Mr Tyrrell has sufficient experience that is relevant to the style of mineralisation and type of deposit under consideration and to the activity being undertaken to qualify as a Competent Person as defined in the 2012 Edition of the "Australasian Code for Reporting of Exploration Results, Mineral Resources and Ore Reserves". Mr Tyrrell consents to the inclusion in the report of the matters based on this information in the formand context in which it appears.

Mineral Resources

The information in this report that relates to the Mineral Resource estimation for Gruyere open pit is based on information compiled by Mr Mark Roux. Mr Roux is an employee of Gold Fields Australia, is a Member of the Australasian Institute of Mining and Metallurgy (MAusIMM 324099) and is registered as a Professional Natural Scientist (400136/09) with the South African Council for Natural Scientific Professions. Mr John Donaldson, Principal Resource Geologist for Gold Road has endorsed the Open Pit Mineral Resource for Gruyere on behalf of Gold Road.

Mr Donaldson is an employee of Gold Road and a Member of the Australian Institute of Geoscientists and a Registered Professional Geoscientist (MAIG RPGeo Mining 10147). Mr Donaldson is a shareholder and a holder of Performance Rights.

The information in this report that relates to the Mineral Resource estimation for Gruyere Underground is based on information compiled by Mr John Donaldson, Principal Resource Geologist for Gold Road and Mr Steven Hulme, Principal - Corporate Development for Gold Road.

Mr Hulme is an employee of Gold Road and is a Member and a Chartered Professional of the Australasian Institute of Mining and Metallurgy (MAusIMM CP 220946). Mr Hulme is a shareholder and a holder of Performance Rights.

The information in this report that relates to the Mineral Resource estimation for Attila, Orleans, Argos, Montagne, Alaric, YAM14, Central Bore, Gilmour and Renegade is based on information compiled by Mr John Donaldson, Principal Resource Geologist for Gold Road and Mrs Jane Levett, previously employed by Gold Road now independent consultant (Little Beach Consulting).

Mrs Levett is a Member of the Australasian Institute of Mining and Metallurgy and a Chartered Professional (MAusIMM CP 112232).

Messrs Roux and Donaldson and Mrs Levett have sufficient experience that is relevant to the style of mineralisation and type of deposit under consideration and to the activity being undertaken to qualify as Competent Persons as defined in the 2012 Edition of the "Australasian Code for Reporting of Exploration Results, Mineral Resources and Ore Reserves". Messrs Roux and Donaldson and Mrs Levett consent to the inclusion in the report of the matters based on this information in the form and context in which it appears.

Ore Reserves

The information in this report that relates to the Ore Reserve estimation for Gruyere is based on information compiled by Mr Steven Hulme, Principal - Corporate Development for Gold Road.

• Mr Hulme is an employee of Gold Road and is a Member and a Chartered Professional of the Australasian Institute of Mining and Metallurgy (MAusIMM CP 220946). Mr Hulme is a shareholder and a holder of Performance Rights.

The information in this report that relates to the Ore Reserve estimation for Attila, Argos, Montagne, and Alaric, is based on information compiled by Mr Steven Hulme, Principal - Corporate Development for Gold Road.

Mr Hulme has sufficient experience that is relevant to the style of mineralisation and type of deposits under consideration and to the activity currently being undertaken to qualify as a Competent Person as defined in the 2012 Edition of the 'Australasian Code for Reporting of Exploration Results, Mineral Resources and Ore Reserves'. Mr Hulme consents to the inclusion in this announcement of the matters based on this information in the form and context in which it appears.

New Information or Data

Gold Road confirms that it is not aware of any new information or data that materially affects the information included in the original market announcements and, in the case of estimates of Mineral Resources and Ore Reserves that all material assumptions and technical parameters underpinning the estimates in the relevant market announcement continue to apply and have not materially changed.

The Company confirms that the formand context in which the Competent Person's findings are presented have not materially changed from the original market announcement.

GJV MINERAL RESOURCE TABLE

	Gruyere Project Joint Venture - 100% basis			Gold Road Attributable		
Project Name / Category	Tonnes (Mt)	Grade (g/t Au)	Contained Metal (Moz Au)	Tonnes (Mt)	Grade (g/t Au)	Contained Metal (Moz Au)
Gruyere JV Mineral Resources						
Gruyere Open Pit Total	152.61	1.33	6.51	76.31	1.33	3.26
Measured	16.62	1.07	0.57	8.31	1.07	0.29
Indicated	106.33	1.35	4.62	53.16	1.35	2.31
Measured and Indicated	122.95	1.31	5.19	61.47	1.31	2.60
Inferred	29.67	1.38	1.32	14.83	1.38	0.66
Golden Highway + YAM14 Total	16.73	1.43	0.77	8.36	1.43	0.38
Measured	0.00	-	0.00	0.00	-	0.00
Indicated	10.91	1.49	0.52	5.45	1.49	0.26
Measured and Indicated	10.91	1.49	0.52	5.45	1.49	0.26
Inferred	5.82	1.32	0.25	2.91	1.32	0.12
Central Bore	0.24	13.05	0.10	0.12	13.05	0.05
Measured	-	-	-	-	-	-
Indicated	-	-	-	-	-	-
Measured and Indicated	-	-	-	-	-	-
Inferred	0.24	13.05	0.10	0.12	13.05	0.05
Total Gruyere JV	169.58	1.35	7.38	84.79	1.35	3.69



GRUYERE UNDERGROUND RESOURCE

	G old Road Attributable		able
Project Name / Category	Tonnes	Grade	Contained Metal
	(Mt)	(g/t Au)	(Moz Au)
Gruyere Underground Mineral Resource - Gold Road Attributable			
Inferred	10.93	1.46	0.51
Total Gruyere Underground	10.93	1.46	0.51



GOLD ROAD 100% YAMARNA RESOURCE TABLE

		Gold Road Attributable			
Dusingt Name / Catagony	Tonn	es Grade	Contained Metal		
Project Name / Category	(Mt)) (g/t Au)	(Moz Au)		
Renegade	1.86	1.13	0.07		
Inferred	1.86	1.13	0.07		
Gilmour OP	2.29	2.80	0.21		
Measured	-	-	-		
Indicated	0.59	6.78	0.13		
Measured and Indicated	0.59	6.78	0.13		
Inferred	1.70	1.42	0.08		
Gilmour UG	0.59	5.14	0.10		
Measured	-	-	-		
Indicated	0.06	4.17	0.01		
Measured and Indicated	0.06	4.17	0.01		
Inferred	0.53	5.25	0.09		
Smokebush	1.09	2.61	0.09		
Inferred	1.09	2.61	0.09		
Warbler	0.62	2.14	0.04		
Inferred	0.62	2.14	0.04		
Total Gold Road 100% Owned	6.45	2.44	0.51		
Measured	-	-	-		
Indicated	0.65	6.55	0.14		
M easured and Indicated	0.65	6.55	0.14		
Inferred	5.80	1.98	0.37		
Total Gold Road Attributable (50% & 100% owned)	102.82	1.43	4.73		
Measured	8.31	1.07	0.29		
Indicated	59.27	1.42	2.71		
M easured and Indicated	67.58	1.38	3.00		
Inferred Za GOLD	34.59	1.54	1.72		

GJV ORE RESERVE TABLE

	Gruyere Project Joint Venture - 100% Basis			Gold Road Attributable			
Project Name / Category	Tonnes (Mt)	Grade (g/t Au)	Contained Metal (Moz Au)	Tonnes (Mt)	Grade (g/t Au)	Contained Metal (Moz Au)	
G ruyere OP Total	101.77	1.27	4.16	50.89	1.27	2.08	
Proved	16.74	1.04	0.56	8.37	1.04	0.28	
Probable	85.03	1.32	3.60	42.51	1.32	1.80	
Golden Highway Total	7.32	1.26	0.30	3.66	1.26	0.15	
Proved	0.00	0.00	0.00	0.00	0.00	0.00	
Probable	7.32	1.26	0.30	3.66	1.26	0.15	
Total Gruyere JV	109.10	1.27	4.45	54.55	1.27	2.23	
Proved	16.74	1.04	0.56	8.37	1.04	0.28	
Probable	92.35	1.31	3.89	46.18	1.31	1.95	



MINERAL RESOURCE & ORE RESERVE

NOTES

Mineral Resource Notes:

- All Mineral Resources are completed in accordance with the JORC Code 2012 Edition
- All figures are rounded to reflect appropriate levels of confidence. Apparent differences may occur due to rounding
- Mineral Resources are inclusive of Ore Reserves. Gruyere Measured category includes Surface Stockpiles (5.3Mt at 0.73g/t Au for 126koz). Mineral Resources depleted for mining
- The Gruyere JV is a 50:50 joint venture between Gold Road and Gruyere Mining Company Pty Ltd, a wholly owned Australian subsidiary of Gold Fields Ltd. Figures are reported on a 100% basis unless otherwise specified, 50% is attributable to Gold Road. Gold Road's 50% attributable Mineral Resource for Gruyere Underground is reported independently of the Gruyere JV
- The Gruyere and Golden High way Op en Pit Mineral Resources are reported between 0.41 to 0.55 (oxide) and 0.44 to 0.66 (fresh) g/t Au cut-off grade allowing for dilution, processing costs, recovery and haulage to the Gruyere Mill. The YAM14 Open Pit Mineral Resource is reported at 0.4 g/t Au cut-off grade and the Renegade, Gilmour, Smokebush and Warbler Mineral Resource are reported at 0.5 g/t Au cut-off grade allowing for processing costs, recovery and haulage to the Gruyere Mill
- All Open Pit Mineral Resources are constrained within an A\$2,000 per ounce (Gruyere JV) or an A\$2,200 per ounce (Gold Road 100%) optimised pit shell derived from mining, processing and geotechnical parameters from the Golden Highway PFS, the Gruyere FS and current Gruyere JV operational cost data
- The Underground Mineral Resource at Gruyere was evaluated by Gold Road on the same geology model used to estimate the Open Pit Mineral Resource reported as at 31 December 2021. The model was evaluated exclusively below the A\$2,000 per ounce pit optimisation shell utilised to constrain the Open Pit Mineral Resource and is reported as 100% in the Inferred category
- The Underground Mineral Resource at Gruyere is constrained by Mineable Shape Optimis er (MSO) shapes of dimensions consistent with underground mass mining methods. The MSO shapes are optimised at cut-off grades based on benchmarked mining costs, current Gruyere operating costs and processing recoveries at an A\$2,000 per ounce gold price.
- Underground Mineral Resources at Gruyere considered appropriate for potential mass mining exploitation in the Central Zone are constrained within MSO shapes of 25 metre minimum mining width in a transverse orientation and 25 metre sub-level interval, and are optimised to a cut-off grade of 1.0 g/t Au
- Underground Mineral Resources at Gruyere considered appropriate for potential mass mining exploitation in the Northern Zone are constrained within MSO shapes of 5 metre minimum mining width in longitudinal orientation and 25 metre sub-level interval, and are optimised to a cut-off grade of 1.5g/t Au
- Underground Mineral Resources at Central Bore are constrained by a 1.5 metre minimum stope width that are optimised to a 3.5 g/t Au cut-off reflective of an A\$1,850 per ounce gold price
- Underground Mineral Resources at Gilmour are constrained by an area defined by a 2.0 metre minimum stope width and a 3.0 g/t Au cut-off reflective of an A\$2,200 per ounce gold price
- Underground Mineral Resources are reported with diluted tonnages and grades based on minimum stope widths

Ore Reserve Notes:

- All Ore Reserves are completed in accordance with the 2012 JORC Code Edition
- All figures are rounded to reflect appropriate levels of confidence. Apparent differences may occur due to rounding. All dollar amounts are in Australian dollars unless otherwise stated
- The Gruyere JV is a 50:50 joint venture between Gold Road and Gruyere Mining Company Pty Limited, a wholly owned Australian subsidiary of Gold Fields Ltd. Figures are reported on a 100% basis unless otherwise specified. 50% is attributable to Gold Road
- Gold Road holds an uncapped 1.5% net smelter return royalty on Gold Fields' share of production from the Gruyere JV once total gold production exceeds 2 million ounces
- The pit design for reporting the Gruyere Ore Reserve is derived from mining, processing and geotechnical parameters as defined by operational studies, PFS level studies completed between 2019 and 2021 and the 2016 FS. The Ore Reserve is reported using the 2021 Mineral Resource model constrained within the pit design (which is derived from a A\$1,575 per ounce optimisation) and with Ore Reserves reported at A\$1,750 per ounce gold price
- The Ore Reserve for the Golden Highway Deposits which include Attila, Argos, Montagne, and Alaric is constrained within an A\$1,750 per ounce mine design derived from mining, processing and geotechnical parameters as defined by 2020 PFS and operational studies
- The Ore Reserve is evaluated using variable cut-off grades: Gruyere 0.5 g/t Au (fresh, transitional and oxide). Attila 0.6 g/t Au (fresh and transitional), 0.5 g/t Au (oxide). Argos 0.6 g/t Au (fresh, transitional and oxide). Montagne 0.6 g/t Au (fresh), 0.5 g/t Au (oxide and transitional). Alaric 0.6 g/t Au (fresh), 0.5 g/t Au (oxide and transitional)
 - Ore block tonnage dilution and mining recovery estimates: Gruyere -4% and 98%. Attila 21% and 99%. Argos 17% and 89%. Montagne 17% and 89%. Alaric 31% and 99%.
 - Gruyere Proved category includes Surface Stockpiles (5.3Mt at 0.73g/t Au for 126koz). Ore Reserves are depleted for mining

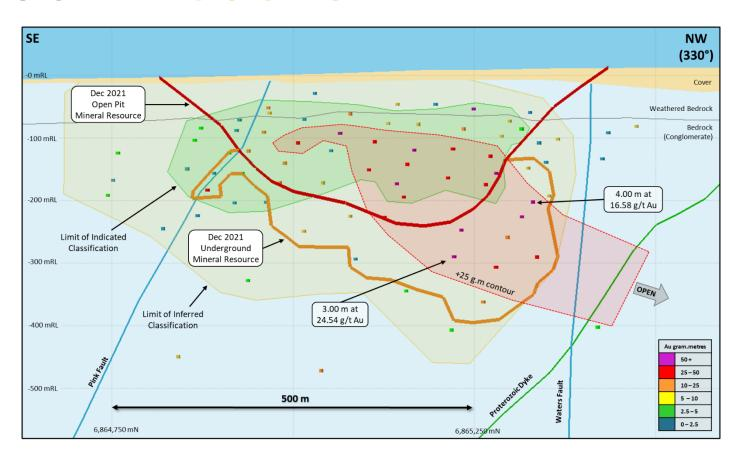


HEDGE BOOK 31 DECEMBER 2021

Calendar Year	Quarter	Quarterly Volume Ounces	Weighted Average Price A\$/oz
2022	31 March	8,700	1,911
	30 June	8,700	1,977
	30 September	9,500	1,899
	31 December	6,480	1,735
Total		33,380	1,891



GILMOUR RESOURCE



SMOKEBUSH RESOURCE

