

15 February 2022

Company Announcements Platform ASX Limited 20 Bridge Street SYDNEY NSW 2000

Dear Sir / Madam

Investor Presentation - RIU Explorers

In accordance with Gold Road Resource Limited's Continuous Disclosure Policy, enclosed is a copy of the Investor Presentation which is being released to the ASX Market Announcements Platform ahead of today's presentation at the RIU Explorers conference.

This release has been authorised by the Board of Directors.

Yours faithfully

Gold Road Resources Limited

Hayden Bartrop Company Secretary ASX Code GOR

ABN 13 109 289 527

COMPANY DIRECTORS

.....

Tim Netscher Chairman

Duncan Gibbs

Managing Director & CEO

Brian Levet

Non-Executive Director

Denise McComish
Non-Executive Director

Maree Arnason

Non-Executive Director

Hayden Bartrop

Company Secretary

CONTACT DETAILS

Principal & Registered Office Level 2, 26 Colin St West Perth WA 6005

www.goldroad.com.au perth@goldroad.com.au

T +61 8 9200 1600 F +61 8 6169 0784



For further information, please visit www.goldroad.com.au $\,$ or contact:

Gold Road Resources

Duncan Hughes

Manager – Corporate Development & Investor Relations

Tel: +61 8 9200 1600

Media Enquiries

Peter Klinger

pklinger@canningspurple.com.au

Cannings Purple

Tel: +61 411 251 540

FOCUSED ON GROWTH

FEBRUARY 2022

RIU EXPLORERS CONFERENCE



ANDREW TYRRELL - GM DISCOVERY

DISCLAIMER IMPORTANT NOTICES

Nature of this document: The purpose of this presentation is to provide general information about Gold Road Resources Limited (the 'Company'). Unless otherwise stated herein, the information in this presentation is based on the Company's own information and estimates. In attending this presentation or viewing this document you agree to be bound by the following terms and conditions. This document has been prepared by the Company. Information in this document should be read in conjunction with other announcements made by the Company to the Australian Securities Exchange and available at www.goldroad.com.au or www.goldroad.com.au or www.asx.com.

Not an offer: This presentation is for information purposes only and does not constitute or form any part of any offer or invitation to sell or issue, or any solicitation of any offer to purchase or subscribe for, any securities in the Company in any jurisdiction. This presentation and its contents must not be distributed, transmitted or viewed by any person in any juris diction where the distribution, transmission or viewing of this document would be unlawful under the securities or other laws of that or any other jurisdiction.

Not financial product advice: This presentation does not take into account the individual investment objectives, financial situation and particular needs of each of the Company's Shareholders. You may wish to seek independent financial and taxation advice before making any decision in respect of this presentation. Neither the Company nor any of its related bodies corporate is licensed to provide financial product advice in respect of the Company's securities or any other financial products.

Forward-looking statements: Certain statements in the presentation are or may be "forward-looking statements" and represent the Company's intentions, projections, expectations or beliefs concerning, among other things, future operating and exploration results or the Company's future performance. These forward looking statements speak, and the presentation generally speaks, only at the date hereof. The projections, estimates and beliefs contained in such forward looking statements necessarily involve known and unknown risks and uncertainties, and are necessarily based on assumptions, which may cause the Company's actual performance, results and achievements in future periods to differ materially from any express or implied estimates or projections. Accordingly, readers are cautioned not to place undue reliance on forward looking statements. Relevant factors which may affect the Company's actual performance, results and achievements include changes in commodity price, foreign exchange fluctuations and general economic conditions, increased costs and demand for production inputs, the speculative nature of exploration and project development, diminishing quantities or grades of reserves, political and social risks, changes to laws and regulations, environmental conditions, and recruitment and retention of personnel.

Disclaimer: No representation or warranty, express or implied, is made by the Company that the material contained in this presentation will be achieved or prove to be correct. Except for statutory liability which cannot be excluded, each of the Company, its directors, officers, employees, advisers and agents expressly disclaims any responsibility for the accuracy, fairness, sufficiency or completeness of the material contained in this presentation, or any opinions or beliefs contained in this document, and excludes all liability whatsoever (including in negligence) for any loss or damage which may be suffered by any person as a consequence of any information in this presentation or any error or omission there from. The Company is under no obligation to update or keep current the information contained in this presentation or to correct any inaccuracy or omission which may become apparent, or to furnish any person with any further information. Any opinions expressed in the presentation are subject to change without notice.

Unverified information: This presentation may contain information (including information derived from publicly available sources) that has not been independently verified by the Company.



DELIVERING SHAREHOLDER VALUE



GRUYERE IS DELIVERING

Building a platform for growth Free cash flow generator



LONG LIFE & GROWTH¹

Growing production to ~350 kozpa Long-life, low-cost production > 10 years Underground potential



MEANINGFUL DISCOVERY

Exploration Excellence
Exploring for a second operation at Yamarna



CONSISTENT DIVIDEND PAYER





GRUYERE GOLD MINE

A TIER ONE GOLD PRODUCER



*100% bas is unless otherwise stated. Refer to ASX announcements dated 15 February 2021, 27 October 2021 & 31 January 2022
The 2-Year mine outlook is based off a 3-year outlook announced on 15 February 2021 and is underpinned wholly by Ore Reserves (35% proven and 65% probable), and the Ore Reserve has been prepared by a competent person in accordance with the JORC Code. Please refer to Ore Reserve Estimate September 2021 for Gruyere and the Competent Persons Statement within this presentation.

RESOURCES AND RESERVES

GROWTH BEYOND 2023

Gruyere JV (31 December 2020)¹

- Total Mineral Resources (Dec 2020)¹: 6.7 Moz
- Gruyere Open Pit (5.7 Moz); Golden Highway (1.0 Moz)
- Total Ore Reserves (Sep 2021)²: 4.5 Moz

Gruyere Underground Resource (February 2021)¹

Gold Road Attributable (50%) Inferred 0.9 Moz

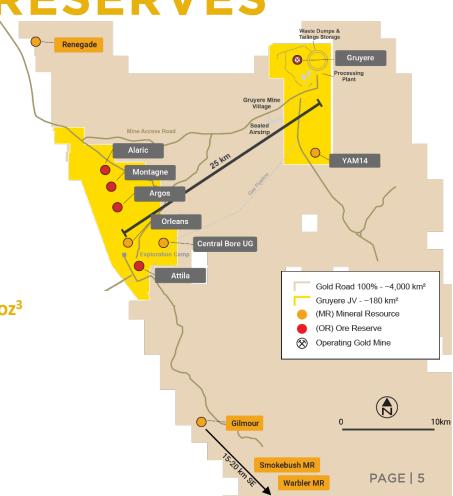
Gold Road 100% Owned Yamarna Resources of 0.51 Moz³

Gold Road's Growth strategy

- Gruyere: 2-year Mine Outlook and underground potential
- Discovery: Exploring for a second operation at Yamarna



¹ Refer to ASX announcement dated 15 February 2021



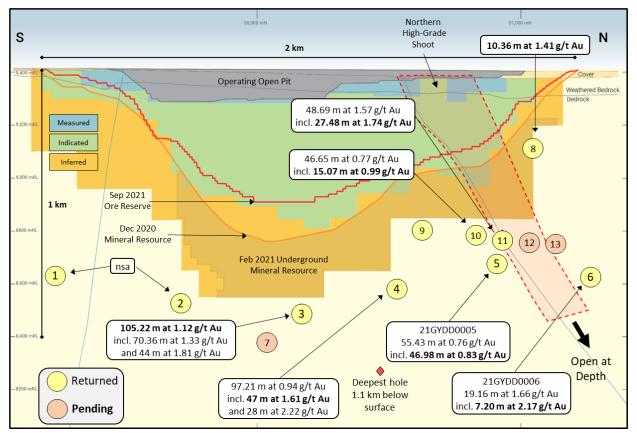


²Refer to ASX Announcement dated 27 October 2021

³Refer to ASX Announcement dated 31 January 2022

GRUYERE DEEP DRILLING

UNDERSTANDING THE SCALE OF THE MINERALISED SYSTEM





PAGE | 6

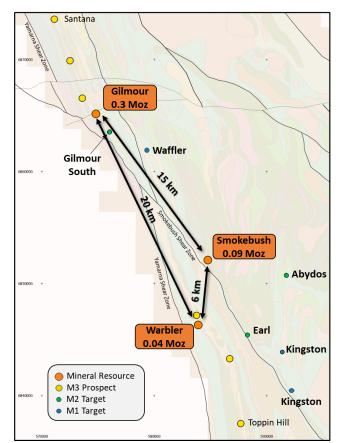
RESOURCES AND RESERVES

YAMARNA GROWTH

Gold Road 100% Owned Yamarna Resources

- 70% (0.21 Moz) increase in Mineral Resources¹
- 6.4 Mt at 2.44 g/t Au for 0.51 Moz
- Optionality on potential future standalone operation or toll treat

Gold Road (100% owned) - December 2021							
Mineral Resource	Tonnes (Mt)	Grade (g/t Au)	Contained Metal (Moz Au)				
Renegade Open Pit	1.86	1.13	0.07				
Gilmour Open Pit & Underground	2.87	3.28	0.30				
Smokebush Open Pit	1.09	2.61	0.09				
Warbler Open Pit	0.62	2.14	0.04				
Total	6.45	2.44	0.51				





EXPLORATION

STRATEGY OF MEANINGFUL DISCOVERY



- Targeting a 100% owned operation
 - Exploring for >1 Moz discoveries on 100% ground
 - Strategy aligned to a discovery that 'moves the dial'
 - Focus on high priority targets in Southern Project Area
- 2022 Exploration Budget of A\$30M¹ (excl. Gruyere JV)
- Stage gate approach to exploration investment













Project Generation
Opportunity Indentification

Target Generated
Anomaly Definition

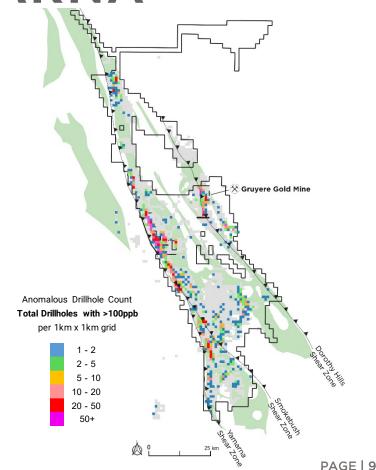
Anomaly Generated Framework Drilling

Prospect Defined Definition Drilling ineral Resource efinition Drilling ad Studies Ore Reserve Grade Control and Studies

EXPLORATION YAMARNA

UNDER EXPLORED 'FRONTIER'

- Yamarna offers a compelling value proposition
 - Tier 1 belt-scale opportunity
 - Under-explored 'frontier' greenstone belt
 - Favourable global mining jurisdiction of Western Australia
- Exploring for a discovery to support a future standalone operation
- Unlocking the mineral potential through an integrated scientific targeting approach

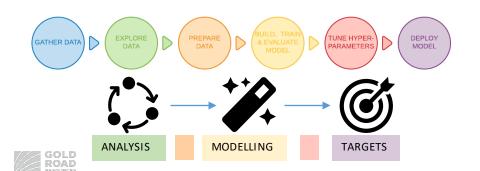


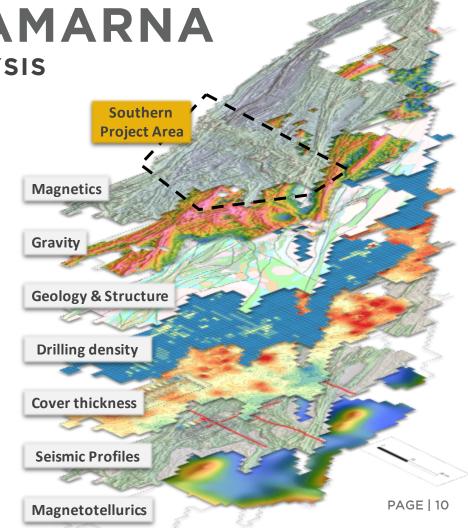


EXPLORATION YAMARNA

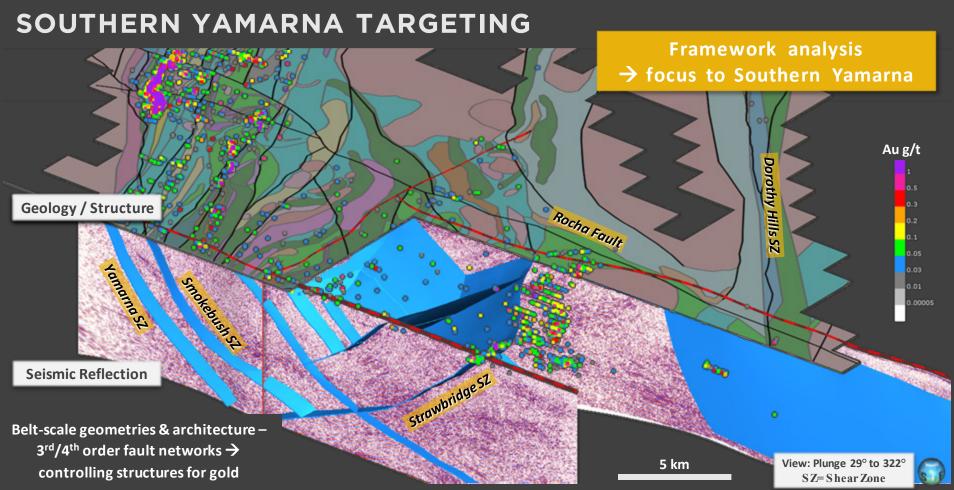
DISCOVERY FRAMEWORK ANALYSIS

- Framework Studies foundation for disciplined, effective exploration
- Discovery through systematic exploration of quality targets
- Integration of multiple key data / information sets
- Rate and rank opportunities
- Plan and test priority targets





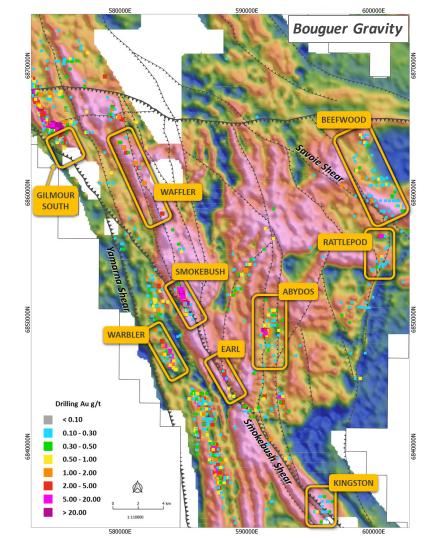
EXPLORATION YAMARNA



EXPLORATION SOUTHERN PROJECT AREA

- Southern Project Area remains a key focus for exploration
- Key geological elements 'The Right Stuff'
 - Broadest and thickest greenstone package
 - Fundamental structural architecture
 - Favourable host rocks 'fertile' granites, porphyry intrusions, differentiated mafic intrusions
- Remote location and extensive cover sequences
- Multi-kilometre regolith anomalies defined through aircore
- Multi-economic intersections returned in bedrock
- Target testing & target generation in 2022





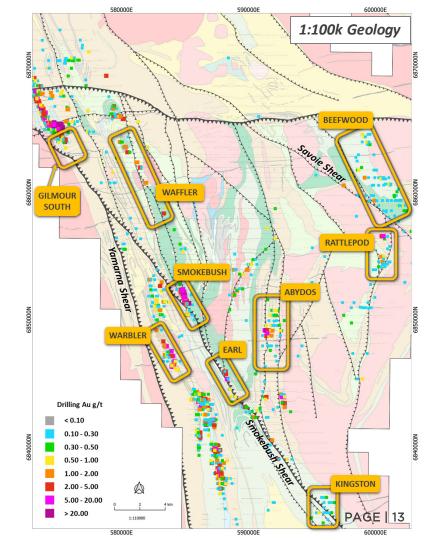
EXPLORATION

SOUTHERN PROJECT AREA

Several highly prospective targets including;

- Abydos (Milestone 2)
 - >3 km gold-in-regolith and bedrock, multiple laminated quartz veins, sericite-albite-pyrite altered porphyry
 - 22 metres at 1.38 g/t Au & 4 metres at 9.13 g/t Au
- Earl (Milestone 2)
 - shear hosted mineralisation, biotite-pyrite altered sediment-dolerite package
 - 17 metres at 1.27 g/t Au & 15 metres at 1.18 g/t Au
- Waffler (Milestone 1)
 - >4 kilometre gold-in-regolith trend, quartz vein hosted
 - 10 metres at 1.03 g/t Au






EXPLORATION EXCELLENCE

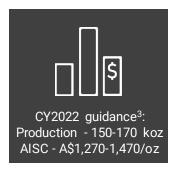
- Discovery-driven, technically capable team
- Integrated and holistic approach to mineral system understanding
- Innovative data acquisition, automation and analyses
- Systematic and effective target testing
- Enhancing the value of the exploration project pipeline







SUSTAINABLE VALUE FOR SHAREHOLDERS

















INVESTOR RELATIONS ENQUIRES

Duncan Hughes: Manager – Corporate Development & Investor Relations Tel: +61 8 9200 1600 | duncan.hughes@goldroad.com.au

PAGE | 15

^{*100%} basis. Otherwise Gold Road attributable. Gold Road operates to a calendar financial year

¹ As at 31 December 2021. Refer to ASX Announcement dated 31 January 2022

 $^{^2}$ Refer to ASX announcement dated 15 February 2021, 31 January 2022 and 27 October 2021. Resources and Reserves attributable to Gold Road

³ Refer to ASX announcement dated 31 January 2022. Gold Road attributable.

⁴ Refer to ASX announcements dated 16 September 2020, 10 March 2021 and 9 September 2021. Future dividends are subject to Gold Road Dividend Policy and subject to Board approval.

APPENDICES

- Competent Persons Statement
- Mineral Resource and Ore Reserve Tables





COMPETENT PERSONS STATEMENT

Exploration Results

The information in this report which relates to Exploration Results is based on information compiled by Mr Andrew Tyrrell, General Manager – Discovery for Gold Road. Mr Tyrrell is an employee of Gold Road, and a Member of the Australasian Institute of Geoscientists (MAIG 7785). Mr Tyrrell is a holder of Gold Road Performance Rights. Mr Tyrrell has sufficient experience that is relevant to the style of mineralisation and type of deposit under consideration and to the activity being undertaken to qualify as a Competent Person as defined in the 2012 Edition of the "Australasian Code for Reporting of Exploration Results, Mineral Resources and Ore Reserves". Mr Tyrrell consents to the inclusion in the report of the matters based on this information in the formand context in which it appears.

Mineral Resources

The information in this report that relates to the Mineral Resource estimation for Gruyere open pit is based on information compiled by Mr Mark Roux. Mr Roux is an employee of Gold Fields Australia, is a Member of the Australasian Institute of Mining and Metallurgy (MAusIMM 324099) and is registered as a Professional Natural Scientist (400136/09) with the South African Council for Natural Scientific Professions. Mr John Donaldson, Principal Resource Geologist for Gold Road has endorsed the Open Pit Mineral Resource for Gruyere on behalf of Gold Road.

Mr Donaldson is an employee of Gold Road and a Member of the Australian Institute of Geoscientists and a Registered Professional Geoscientist (MAIG RPGeo Mining 10147). Mr Donaldson is a shareholder and a holder of Performance Rights.

The information in this report that relates to the Mineral Resource estimation for Gruyere Underground is based on information compiled by Mr John Donaldson, Principal Resource Geologist for Gold Road and Mr Steven Hulme, Principal - Corporate Development for Gold Road.

Mr Hulme is an employee of Gold Road and is a Member and a Chartered Professional of the Australasian Institute of Mining and Metallurgy (MAusIMM CP 220946). Mr Hulme is a shareholder and a holder of Performance Rights.

The information in this report that relates to the Mineral Resource estimation for Attila, Orleans, Argos, Montagne, Alaric, YAM14, Central Bore, Gilmour and Renegade is based on information compiled by Mr John Donaldson, Principal Resource Geologist for Gold Road and Mrs Jane Levett, previously employed by Gold Road now independent consultant (Little Beach Consulting).

Mrs Levett is a Member of the Australasian Institute of Mining and Metallurgy and a Chartered Professional (MAusIMM CP 112232).

Messrs Roux and Donaldson and Mrs Levett have sufficient experience that is relevant to the style of mineralisation and type of deposit under consideration and to the activity being undertaken to qualify as Competent Persons as defined in the 2012 Edition of the "Australasian Code for Reporting of Exploration Results, Mineral Resources and Ore Reserves". Messrs Roux and Donaldson and Mrs Levett consent to the inclusion in the report of the matters based on this information in the form and context in which it appears.

Ore Reserves

The information in this report that relates to the Ore Reserve estimation for Gruyere is based on information compiled by Mr Steven Hulme, Principal - Corporate Development for Gold Road.

• Mr Hulme is an employee of Gold Road and is a Member and a Chartered Professional of the Australasian Institute of Mining and Metallurgy (MAusIMM CP 220946). Mr Hulme is a shareholder and a holder of Performance Rights.

The information in this report that relates to the Ore Reserve estimation for Attila, Argos, Montagne, and Alaric, is based on information compiled by Mr Steven Hulme, Principal - Corporate Development for Gold Road.

Mr Hulme has sufficient experience that is relevant to the style of mineralisation and type of deposits under consideration and to the activity currently being undertaken to qualify as a Competent Person as defined in the 2012 Edition of the 'Australasian Code for Reporting of Exploration Results, Mineral Resources and Ore Reserves'. Mr Hulme consents to the inclusion in this announcement of the matters based on this information in the form and context in which it appears.

New Information or Data

Gold Road confirms that it is not aware of any new information or data that materially affects the information included in the original market announcements and, in the case of estimates of Mineral Resources and Ore Reserves that all material assumptions and technical parameters underpinning the estimates in the relevant market announcement continue to apply and have not materially changed.

The Company confirms that the form and context in which the Competent Person's findings are presented have not materially changed from the original market announcement.

GJV MINERAL RESOURCE TABLE

31 DECEMBER 2020

	G ruyere P	roject Joint Venture	- 100% basis	0	old Road Attribut	Attributable	
Project Name / Category	Tonnes (Mt)	Grade (g/t Au)	Contained Metal (Moz Au)	Tonnes (Mt)	Grade (g/t Au)	Contained Metal (Moz Au)	
Gruyere JV Mineral Resources							
Gruyere Open Pit Total	135.54	1.31	5.73	67.77	1.31	2.86	
Measured	15.90	1.06	0.54	7.95	1.06	0.27	
Indicated	111.07	1.35	4.81	55.53	1.35	2.40	
Measured and Indicated	126.97	1.31	5.35	63.49	1.31	2.67	
Inferred	8.56	1.37	0.38	4.28	1.37	0.19	
Golden Highway + YAM14 Total	20.03	1.37	0.89	10.02	1.37	0.44	
Measured	0.00	-	0.00	0.00	-	0.00	
Indicated	13.66	1.42	0.62	6.83	1.42	0.31	
Measured and Indicated	13.66	1.42	0.62	6.83	1.42	0.31	
Inferred	6.37	1.28	0.26	3.19	1.28	0.13	
Central Bore	0.24	13.05	0.10	0.12	13.05	0.05	
Measured	-	-	-	-	-	-	
Indicated	-	-	-	-	-	-	
Measured and Indicated	-	-	-	-	-	-	
Inferred	0.24	13.05	0.10	0.12	13.05	0.05	
Total Gruyere JV	155.81	1.34	6.71	77.90	1.34	3.36	



GRUYERE UNDERGROUND RESOURCE

FEBRUARY 2021

	Gold Road Attributable		
Project Name / Category	Tonnes (Mt)	Grade	Contained Metal
		(g/t Au)	(Moz Au)
Gruyere Underground Mineral Resource – Gold Road Attributable			
Inferred	18.47	1.47	0.87
Total Gruyere Underground	18.47	1.47	0.87



GOLD ROAD 100% YAMARNA RESOURCE TABLE

31 DECEMBER 2021

	Tonnes		
cinct Name / Catagony		Grade	Contained Metal
oject Name / Category	(Mt)	(g/t Au)	(Moz Au)
negade	1.86	1.13	0.07
erred	1.86	1.13	0.07
mour OP	2.29	2.80	0.21
easured	-	-	-
dicated	0.59	6.78	0.13
easured and Indicated	0.59	6.78	0.13
erred	1.70	1.42	0.08
mour UG	0.59	5.14	0.10
easured	-	-	-
dicated	0.06	4.17	0.01
easured and Indicated	0.06	4.17	0.01
erred	0.53	5.25	0.09
nokebush	1.09	2.61	0.09
erred	1.09	2.61	0.09
arbler	0.62	2.14	0.04
erred	0.62	2.14	0.04
otal Gold Road 100% Owned	6.45	2.44	0.51
easured	-	-	-
dicated	0.65	6.55	0.14
easured and Indicated	0.65	6.55	0.14
erred	5.80	1.98	0.37
A LO LLD LAWY A LL (TON 0 4000). Dr			

Total Gold Road Attributable (50% & 100% owned)*	102.82	1.43	4.73
Measured	7.95	1.06	0.27
Indicated	63.01	1.41	2.85
Measured and Indicated	70.97	1.37	3.12
Inferred	31.86	1.57	1.61



GJV ORE RESERVE TABLE

30 SEPTEMBER 2021

	G ruyere P	Gruyere Project Joint Venture - 100% Basis			Gold Road Attributable			
Project Name / Category	Tonnes (Mt)	Grade (g/t Au)	Contained Metal (Moz Au)	Tonnes (Mt)	Grade (g/t Au)	Contained Metal (Moz Au)		
G ruyere Total	103.33	1.28	4.24	51.67	1.28	2.12		
Proved	10.80	0.98	0.34	5.40	0.98	0.17		
Probable	92.53	1.31	3.90	46.26	1.31	1.95		
Golden Highway Total	7.07	1.35	0.31	3.54	1.35	0.15		
Proved	0.00	0.00	0.00	0.00	0.00	0.00		
Probable	7.07	1.35	0.31	3.54	1.35	0.15		
Total Gruyere JV	110.41	1.28	4.54	55.20	1.28	2.27		
Proved	10.80	0.98	0.34	5.40	0.98	0.17		
Probable	99.60	1.31	4.20	49.80	1.31	2.10		



MINERAL RESOURCE & ORE RESERVE NOTES

Mineral Resource Notes:

- All Mineral Resources are completed in accordance with the JORC Code 2012 Edition
- All figures are rounded to reflect appropriate levels of confidence. Apparent differences may occur due to rounding
- Mineral Resources are inclusive of Ore Reserves. Gruyere Measured category includes Surface Stockpiles. Mineral Resources are depleted for mining
- The Gruyere JV is a 50:50 joint venture between Gold Road and Gruyere Mining Company Pty Ltd, a wholly owned Australian subsidiary of Gold Fields Ltd. Figures are reported on a 100% basis unless otherwise specified, 50% is attributable to Gold Road. Gold Road's 50% attributable Mineral Resource for Gruyere Underground is reported independently of the Gruyere JV
- All Open Pit Mineral Resources are evaluated using variable cut-off grades allowing for processing costs, recovery and haulage to the Gruyere Mill, and reported at: Gruyere and YAM14 0.4 g/t Au. Attila, Orleans, Argos, Montagne and Alaric 0.5 g/t Au. Renegade, Gilmour, Smokebush and Warbler 0.5 g/t Au
- All Open Pit Mineral Resources are constrained within an A\$2,000 per ounce (Gruyere JV) or an A\$2,200 per ounce (Gold Road 100%) optimised pit shell derived from mining, processing and geotechnical parameters from the Golden Highway PFS, the Gruyere FS and current Gruyere JV operational cost data
- The Underground Mineral Resource at Gruyere was evaluated by Gold Road in February 2021 based on the same estimation model used to estimate the Open Pit Mineral Resource reported as at 31 December 2020. The model was evaluated exclusively below the A\$2,000 per ounce pit optimisation shell utilised to constrain the Open Pit Mineral Resource and is reported as 100% in the Inferred category
- Underground Mineral Resources at Gruyere are constrained by Mineable Shape Optimiser (MSO) shapes of dimensions consistent with underground mass mining methods. The MSO shapes are optimised at cut-off grades based on benchmarked mining costs, current Gruyere operating costs and processing recoveries at an A\$2,000 per ounce gold price.
- Underground Mineral Resources at Gruyere considered appropriate for potential mass mining exploitation in the Central Zone are constrained within MSO shapes of 25 metre minimum mining width in a transverse orientation and 25 metre sub-level interval, and are optimised to a cut-off grade of 1.0 g/t Au
- Underground Mineral Resources at Gruyere considered appropriate for potential mass mining exploitation in the Northern Zone are constrained within MSO shapes of 5 metre minimum mining width in longitudinal orientation and 25 metre sub-level interval, and are optimised to a cut-off grade of 1.5 g/t Au
- Underground Mineral Resources at Central Bore are constrained by a 1.5 metre minimum stope width that are optimised to a 3.5 g/t Au cut-off reflective of an A\$1,850 per ounce gold price
- Underground Mineral Resources at Gilmour are constrained by an area defined by a 2.0 metre minimum stope width and a 3.0 g/t Au cut-off reflective of an A\$2,200 per ounce gold price
- Underground Mineral Resources are reported with diluted tonnages and grades based on minimum stope widths

Ore Reserve Notes:

- All Ore Reserves are completed in accordance with the 2012 JORC Code Edition
- All figures are rounded to reflect appropriate levels of confidence. Apparent differences may occur due to rounding. All dollar amounts are in Australian dollars unless otherwise stated
- The Gruyere JV is a 50:50 joint venture between Gold Road and Gruyere Mining Company Pty Limited, a wholly owned Australian subsidiary of Gold Fields Ltd. Figures are reported on a 100% basis unless otherwise specified, 50% is attributable to Gold Road
- Gold Road holds an uncapped 1.5% net smelter return royalty on Gold Fields' share of production from the Gruyere JV once total gold production exceeds 2 million ounces
- The pit design for reporting the Gruyere Ore Reserve is derived from mining, processing and geotechnical parameters as defined by operational studies, PFS level studies completed between 2019 and 2021 and the 2016 FS. The Ore Reserve is reported using the 2020 Mineral Resource model constrained within the pit design (which is derived from an A\$1,750 per ounce optimisation) and with Ore Reserves reported at an A\$1,750 per ounce gold price
- The Ore Reserve for the Golden Highway Deposits which include Attila, Argos, Montagne, and Alaric is constrained within an A\$1,750 per ounce mine design derived from mining, processing and geotechnical parameters as defined by 2020 PFS and operational studies
- The Ore Reserve is evaluated using variable cut-off grades: Gruyere 0.5 g/t Au (oxide, transitional and fresh). Attila 0.6 g/t Au (fresh), 0.5 g/t Au (oxide and transition). Argos 0.6 g/t Au (fresh and transition), 0.5 g/t Au (oxide). Montagne 0.6 g/t Au (fresh), 0.5 g/t Au (oxide and transition). Alaric 0.6 g/t Au (fresh), 0.5 g/t Au (oxide and transition)
- Ore block tonnage dilution and mining recovery estimates: Gruyere -4.2% and 99.6%. Attila 16% and 96%. Argos 9% and 88%. Montagne 9% and 93%. Alaric 21% and 94%
- Gruyere Proved category includes Surface Stockpiles. Ore Reserves are depleted for mining

